### K.C.S.E. GEOGRAPHY P2 2012 QUESTIONS


### **SECTION A**

Answer all the questions in this section.

1	(a)	What is mining?	(2 marks)		
	(b)	State four benefits of Soda Ash mining to the e	economy of Kenya.	(4 marks)	
2.	(a)	Name two methods used in deep sea fishing.	(2 marl	ks)	
	(b)	State three ways in which the government of K industry.	enya is promoting the	he fishing	
				(3 marks)	
3	(a) A	part from the sun, name three other sources of e	electricity. (3 1	marks)	
	(b)	Give three advantages of using solar energy.	(3 marks	)	
4.	Give three reasons why it is necessary for the government of Kenya to carry out a national census. (3 marks)				
(a)	Identify two methods used to control tsetse flies in Kenya. (2 marks)				
(b)	State three negative effects of uncollected garbage on the environment. (3 marks				

## SECTION B Answer questions 6 and any other two questions in this section.

#### **6**. Study the photograph below and answer question



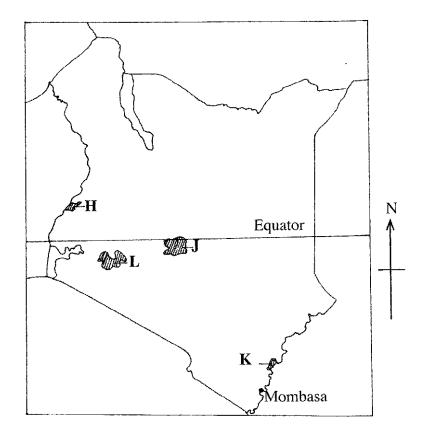
Source: Internet

- (a) (i) Identify the type of photograph shown above. (1 mark)
- (ii) Draw a rectangle measuring 15 cm by 10 cm to represent the area covered by the photograph. (1 mark)
- (iii) On the rectangle, sketch and label **four** main features shown on the photograph. (4 marks)
- (iv) Using evidence from the photograph, identify **two** indicators which show that the area receives high rainfall. (2 marks)
- (b) (i) Name **three** exotic types of dairy cattle reared in Kenya. (3 marks)
  - (ii) Explain **three** human factors that favour dairy farming in the Kenya Highlands. (6 marks)

(C) Explain **four** ways in which dairy farming in Kenya is different from dairy farming in Denmark.

(8 marks)

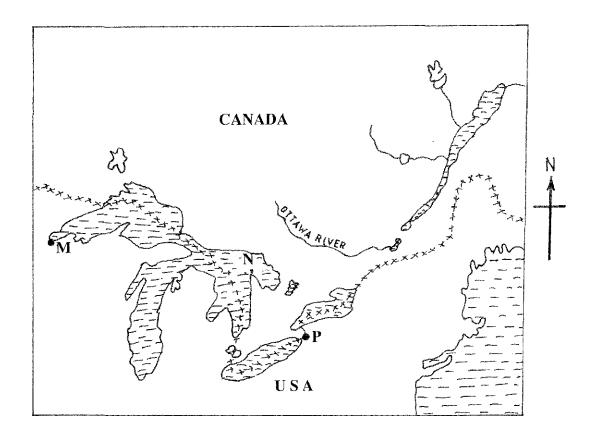
- 7. (a) (i) What is agro-forestry? (2 marks)
- (ii) Give **four** reasons why agro-forestry is encouraged in Kenya. (4 marks)
- (b) Use the map of Kenya below to answer questions (b) (i) and (ii).



- (i) Name the forest reserves marked **H**, **J** and **K**. (3 marks)
- (ii) Explain **four** factors that favour the growth of natural forest in the area marked L. (8 marks)

(c) Ex <sub>1</sub>	plain <b>four</b> problems facing forestry in Kenya.	(8 marks)		
8.	(i) Name <b>two</b> provinces in Canada where wheat	s grown on a large scale. (2 marks)		
(a)	(ii) State <b>three</b> physical conditions that (3 marks)	favour wheat farming in Canada.		
(b)	Compare wheat farming in Kenya and Canada ur (i) research;	der the following subheadings: (2 marks)		
(ii)	government policy;	(2 marks)		
(ii)	transport.	(2 marks)		
(b)	Explain <b>four</b> problems that affect wheat f marks)	farming in Canada. (8		
(c)	Your Geography class intends to carry out a field study on wheat harvesting in a farm.			
(i)	State <b>two</b> reasons for preparing a working	schedule. (2 marks)		
(ii)	Outline <b>two</b> problems that face wheat harvesting	you are likely to find out. (2 marks)		
(iii)	Suppose during the field study you used the interstate <b>two</b> limitations of the method.	view method to collect data, (2 marks)		
9.	(a) (i) Identify the <b>three</b> types of inland water	ways used for transport in Africa. (3 marks)		
(ii)	Give <b>four</b> reasons why the government of Kenya	is expanding pipeline transport. (4 marks)		

- (ii) State **four** conditions of roads in Kenya that may lead to motor vehicle accidents. (4 marks)
- (c) The sketch map below shows the Great Lakes and St. Lawrence Seaway. Use it to answer question C.



# <u>KEY:</u> xxxxxx - International Boundary.

#### Name:

- (i) the ports marked M and P.
- (ii) the Lake marked N.

(d)	Explain <b>four</b> benefits of the G U.S.A. and Canada.	Great Lakes and St. Lawrence Seaway	to the economies of (8 marks)	
10 .	(a) (i) Name <b>two</b> settleme	ent patterns. (2 mark	cs)	
(b)	<ul><li>(ii) Explain four physical factor</li><li>(i) Explain how the following fa</li></ul>	ors that influence settlement.	(8 marks) a town.	
	• Eocation;	(2 mark	rs)	
	• Transport;	(2 marl	ks)	
	• Eand.	(2 marl	ks)	
(ii)	Apart from being a transport and communication centre, give <b>three</b> other functions of Thika town. (3 marks)			
(c)	Explain three positive effects of urbanization to a country. (6 marks)			